MSDI Administrative Boundaries: Managed Areas Update

Meghan Burns Montana State Library

December 2, 2021



Background

- The Montana Natural Heritage Program (MTNHP) began integrating ownership and management data into a land stewardship mapping data system in 1997
- The goal of the Montana Land Stewardship Mapping Project was to manage a single, statewide digital data set that incorporates information from both public and private entities. The project assembles information on land ownership and management, conservation easements, state and federal agencies, and land trusts
- Did not necessarily correspond to ownership may be made up of fee lands, easements, leased lands, etc.

Current Publication

- In 2016 the Montana State Library took over management of the Managed Areas data layer as part of the Boundaries Theme as MSL was already maintaining the Public Lands and Conservation Easements in partnerships with the Montana Department of Revenue as part of the Cadastral Theme
- Goal to provide annual update. Conservation Easements and Public Lands are updated as needed (often monthly)
- The Managed Areas are published by MSL as a file geodatabase, shapefile, and web service. Discover them in the:
 - Data List
 - Digital Atlas
 - Data Bundler
 - Map Gallery
 - MTNHP Natural Heritage MapViewer

Administrative Boundaries

Administrative Boundaries are legally documented and attributed jurisdictional boundaries. These boundaries define the rights, responsibilities, and interests on the land.

Featured Content

- Montana County Map (pdf)
- . List of Counties (xlsx)
- · List of Cities and Towns (xlsx)
- Montana Department of Commerce US Census Bureau Data and Maps
- US Census Bureau 2020 Census Info

New! The U.S. Census Bureau released the 2020 Census Redistricting Summary Files on August 12, 2021



Administrative Boundaries Service

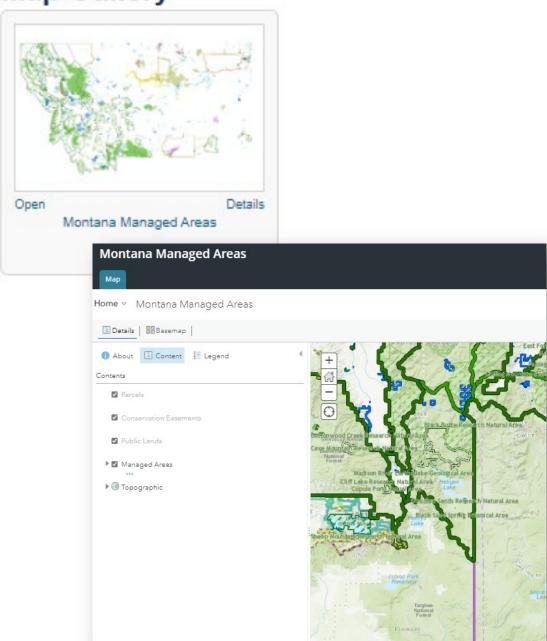
Managed Areas



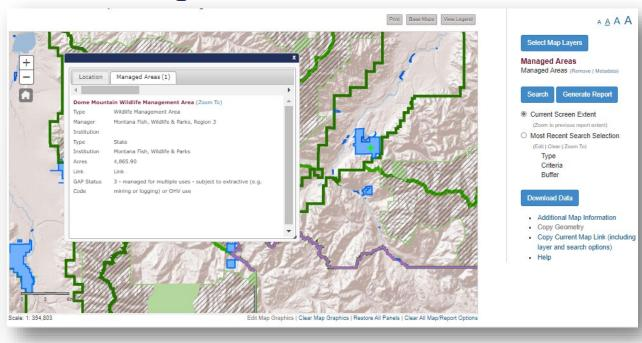
Sub-theme Documentation	DownloadData/ Web Service	Definition	Data Steward	Last Published
Managed Areas	gdb / shp	Boundary of state and federal managed areas in Montana including wilderness, wild and scenic rivers, wildlife management areas, etc.	MSL/Montana Natural Heritage Program	Nov 2021

https://msl.mt.gov/GIS/Boundaries

Map Gallery



Montana Digital Atlas



https://geoinfo.msl.mt.gov/



Management Types Include

Federal

- USFWS
 - National Wildlife Refuges
 - Wilderness
- USDA
 - Forest Service Special Interest Management Areas
 - Wilderness ALPS/WSA
 - Wild and Scenic Rivers
- BLM
 - Outstanding Natural Areas
 - Wild and Scenic Rivers
 - Wilderness Areas
 - Wilderness Study Areas

State

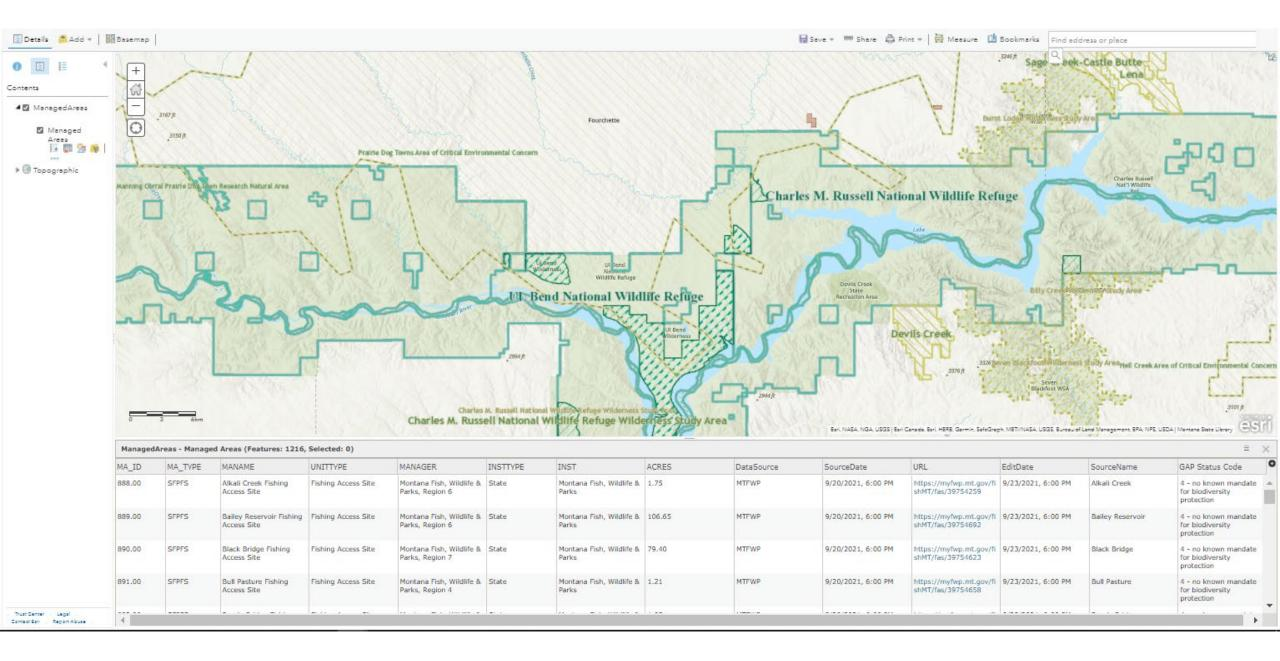
- MT-DNRC State Forest
- MTFWP
 - State Parks
 - Wildlife Management Areas
 - Fishing Access Sites

Tribal

- Reservations
- Tribal Lands

Private

The Nature Conservancy (TNC) Fee Management Units



Fields include: Managed Area Name, Type, Manager, Acres Data Source, Source Date, URL, Edit Date

Latest Updates

- All of the managed areas were reviewed and compared with the source datasets and updated in the database for download and for the web map service
- See the SourceDate field for date that source data was reviewed
- The files for download were reprojected to Montana State Plane NAD83 (2011) meters projection (WKID: 6514)
- GAP Status Code field was added from PAD-US

More Updates

- US Forest Service Ranger District Name Changes
 Name changes: Beaverhead-Deerlodge National Forest, Butte Ranger District (not Jefferson), Beaverhead-Deerlodge National Forest, Wisdom Ranger District now includes Wise River
- Bureau of Land Management
 - New Areas of Critical Environmental Concern (ACEC)
 - New Wilderness Study Areas: Beaver Meadows, Eighteen Mile
- Montana Fish, Wildlife, and Parks
 Fishing Access Sites: Corwin Springs renamed Brogan's Landing; WW White
 Memorial FAS renamed C. Ben White Memorial FAS; New FAS: Selway Park
- Tribal
 - Bison Range now managed by CSKT (Formerly USFWS)
 - Safe Harbor Marsh Preserve now managed by CSKT (Formerly TNC)
 - Tribal Trust Land added
- Now Providing full boundaries for areas that extend outside of Montana (Yellowstone National Park)
- The Nature Conservancy Preserves are now Fee Management Units

Next Steps

- Work with USGS to update PAD-US
- How does USGS update the GAP Status Codes in PAD-US?
 - There is GAP Status Code reference document to help
 - In the absence of other information, USGS assigns GAP Status Codes categorically by Designation Type
 - USGS seeks partners to review and refine conservation measures by designation type, manager, or unit Contact the PAD-US Team at pad-us@usgs.gov for more information.
 - The "GAP Code Source" field in the PAD-US provides a general classification method reference, for example:
 - 'GAP Default' (categorical assignment by Designation Type, Table 12)
 - 'GAP' (Management plan review and assignment following dichotomous key in the reference document).
 - 'TNC'
 - I'll be adding this field to the Managed Areas database
 - PAD-US Version 3.0 coming soon...

https://www.usgs.gov/core-science-systems/science-analytics-and-synthesis/gap/science/protected-areas

For more information visit

https://msl.mt.gov/GIS/Boundaries

Thank you!

Meghan Burns

Montana State Library

mburns2@mt.gov (406) - 444-1550

