Missoula County Control Point Datasheet

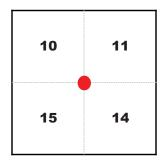
Monument Description: 2-1/2" Brass Cap 4124S Project Name: ALL

Station Description: Section Corner **Date Visited:** July 28, 2010

GPS Visibility: A **Monument Stability:** B **Observer:** SEN - CLG

Quad. Name: Florence

T. 11 N. R. 20 W.



NAD 83 (2007) Lat/Long Position

46°43'07.870"N 114°05'16.854"W

NAVD 88 Elevation: 3200.7 sft.




Photo of Monument




Photo Looking East



Photo Looking South





