Missoula County Control Point Datasheet

Monument Description: 3-1/4" BLM Brass Cap

Project Name: All

Station Description: Section Corner, Common to Sections 14 & 23 Only

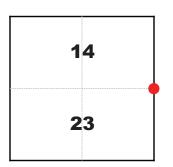
Monument Stability: C GPS Visibility: C

Date Visited: Sept. 15, 2010

Observer: SEN - CLG

Quad. Name: Clinton

T. 12 N. R. 17 W.



NAD 83 (2007) Lat/Long Position

46°47'31.721''N

113°41'21.239"W

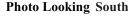
NAVD 88 Elevation: 4601.1 sft.

Photo of Monument



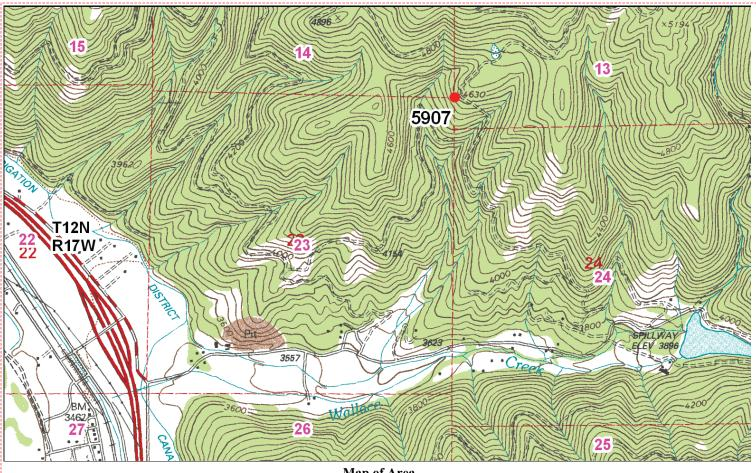
Photo Looking East







Notes:



Map of Area

NO CORNER RECORDATION FORM

Corner Recordation Form or Other Supporting Document