Missoula County Control Point Datasheet

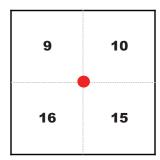
Monument Description: Stone w/ "x" chiseled on top Project Name: Ninemile Prairie

Station Description: Section Corner Date Visited: Aug. 25, 2010

Monument Stability: D GPS Visibility: B Observer: SEN - CLG

Quad. Name: Greenough

T. 14 N. R. 15 W.



NAD 83 (2007) Lat/Long Position

46°58'31.276"N 113°29'37.988"W

NAVD 88 Elevation: 4328.0 sft





Photo of Monument

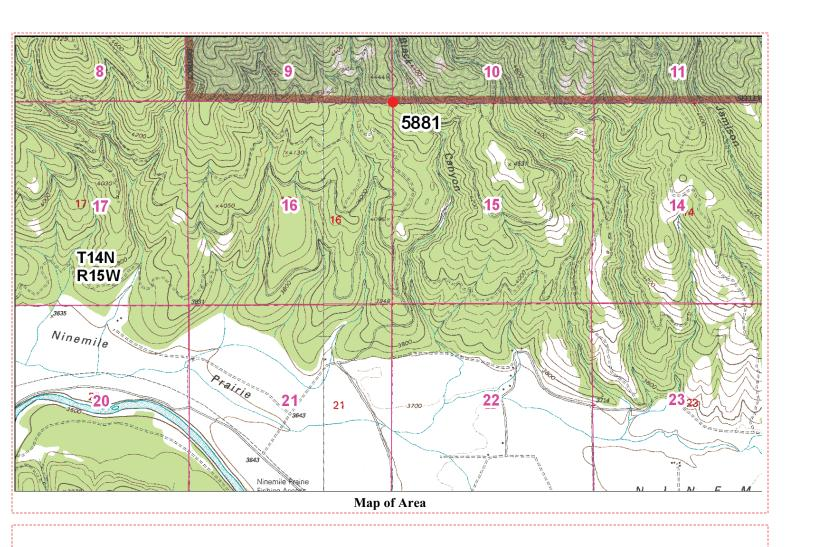


Photo Looking East



Photo Looking South





NO CORNER RECORDATION FORM

Corner Recordation Form or Other Supporting Document