## **Missoula County Control Point Datasheet**

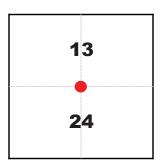
Monument Description: 3-1/4" Aluminum Cap 10998S Project Name: ALL

Station Description: 1/4 Corner Date Visited: July 15, 2010

Monument Stability: C GPS Visibility: A Observer: SEN

Quad. Name: Northwest Missoula

## T. 14 N. R. 20 W.



NAD 83 (2007) Lat/Long Position

46°57'53.340"N 114°04'16.409"W

NAVD 88 Elevation: 3944.4 sft.

## **Notes:**

## **Photo of Monument**



**Photo Looking South** 

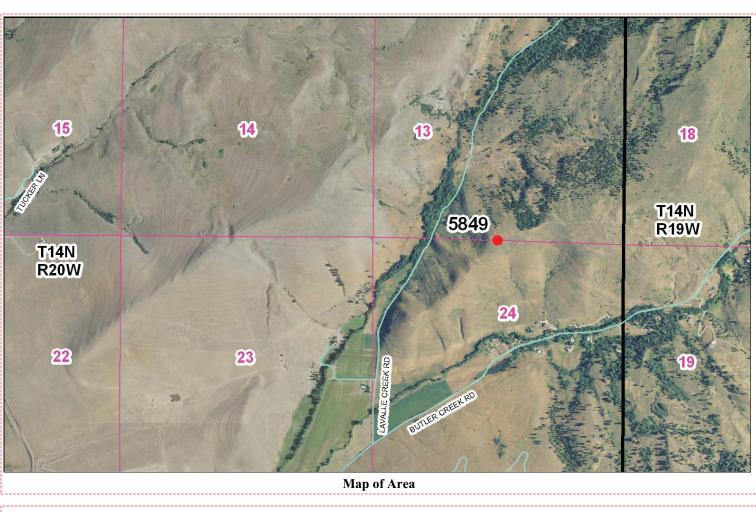



**Photo Looking North** 



**Photo Looking West** 







**Corner Recordation Form or Other Supporting Document**