Missoula County Control Point Datasheet

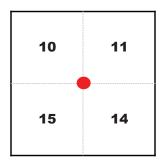
Monument Description: 3-1/4" Aluminum Cap 10998S Project Name: Seeley Lake

Station Description: Section Corner **Date Visited:** Aug 16, 2010

Monument Stability: B **GPS Visibility:** A+ **Observer:** SEN - CLG

Quad. Name: Seeley Lake East

T. 16 N. R. 15 W.



NAD 83 (2007) Lat/Long Position

47°09'00.215"N 113°28'22.664"W

NAVD 88 Elevation: 3978.1 sft.




Photo of Monument

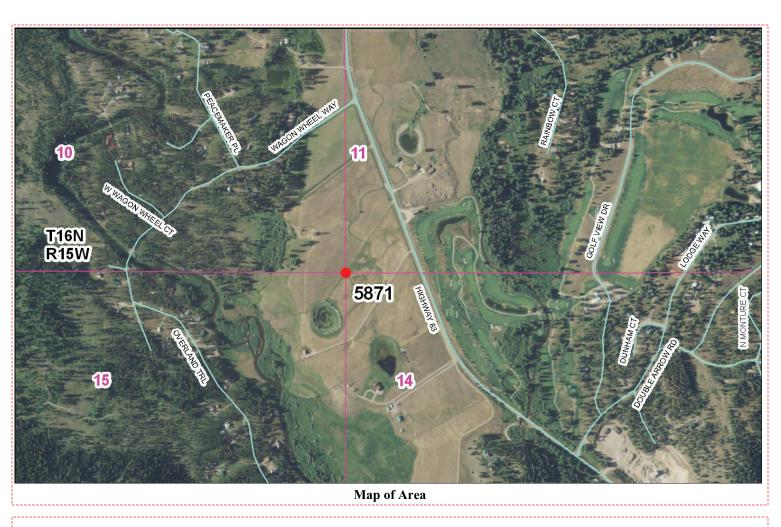


Photo Looking North



Photo Looking South







16 N. R. 15 W. P.M.,M. Missoula County, Montana Corner Common to Sections 10, 11, 14 and 15

RECORD #1: (October 16, 1890) G. L. O. survey by Angus McGillvray

marked with 4 notches on S, and 2 notches on \widetilde{E} , edges, dug pits 24 x 24 x 12 ins., in each sec. 5 1/2 ft. dist., and raised a mound of earth, 2 ft. high, 4 1/2 ft. base, alongside."

RECORD #2: (December, 1974) Corner Recordation Form #357961, by Richard A. Ainsworth "WE FIND: No evidence of corner. Corner falls in cultivated field.
WE ESTABLISH this corner by 1-1/2" aluminum cap on 5/8" Rebar at a double proportioned position with surrounding corners

TO PERPETUATE this corner we could find no bearing object in field."

FOUND: (August 16, 2010) A 1-1/2" aluminum cap, marked 2923S, on a bent 5/8" rebar, in a plowed field.

There are no other bearing objects within limits of this corner

19.6 feet. (post is in fence line) 18.8 feet. (post is in fence line)

SET: A 5/8" x 24" rebar, with a 3-1/4" aluminum cap, marked as shown, in the position of the bent rebar, 1 1/2 feet below the ground surface. From which:
A steel post with MDOH decal bears N 28° W, 19.7 feet, (REC #3 N 24° W, 19.6 feet).
A steel post with MDOH decal bears N 73° W, 18.7 feet, (REC #3 N 71° W, 18.8 feet).

NAD 83 (2007) Lat. Lon. 47°09'00.2154"N 113°28'22.6637"W NAVD88 elevation 3978.1 sft

Positional information determined by static GPS observations, with ties to MSOL, MTUM, and SEEL, using GEOID 2009 for elevation. NAD 83 (2007) SPC Intl. Ft. 1082301.63 N 980940.65 E Missoula Co. GPS #5871

Office of Clerk and Recorder, County of Missoula, Recording Information

4

Cross Index No. J-17 T. 16 N., R. 15 W. P.M., M.

Corner Recordation Form or Other Supporting Document