Montana Lidar Plan

Troy Blandford | Erin Fashoway Montana State Library

ACKNOWLEDGEMENT

Thank you to NSGIC for being the catalyst for this plan.

Thank you to everyone who has reviewed the Montana Lidar Plan.

Comments and suggestions to date were made by:

- Montana Bureau of Mines and Geology
- Montana DNRC
- Montana State Library
- Montana Natural Heritage Program
- USDA NRCS
- USDA Forest Service
- Atlantic
- Quantum Spatial, Inc
- The Sanborn Company, Inc.




National States Geographic Information Council

State Guide to the Development of an Enhanced Elevation (Lidar) Acquisition Plan

> version March 4, 2019

Developed in cooperation with the U.S. Geological Survey (USGS) National Geospatial Program (NGP) 3D Elevation Program (3DEP)



Produced by the Montana State Library in Coordination with the Montana Department of Natural Resources and Conservation

Prepared Pursuant to the Monana Land Information Plan, developed in accordance with Section 90-L-404 (c), Monana Code Anno and,

Prepared for and reviewed by the Montana Bewation Working Group for consideration by he Mon ana Land Information Advisory Council on June 13, 2019

INTRODUCTION

- In April 2018, the Montana State Library became the state lead for elevation data
- First task, develop a plan for statewide lidar coverage
- The guiding principle of the Montana Lidar Plan is to be inclusive and maximize the number of uses and potential benefits.



Measure Distance

Think sonar . . .

Think radar . . .

Think rangefinder . .

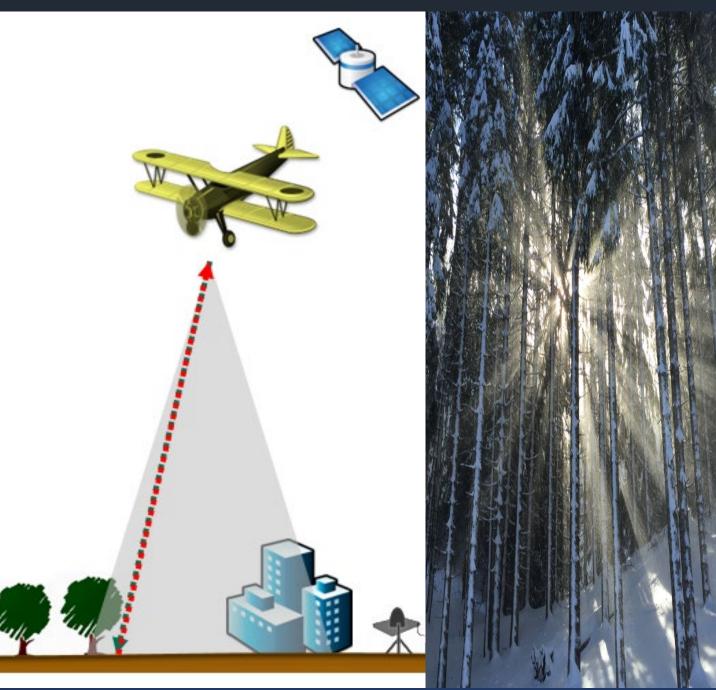
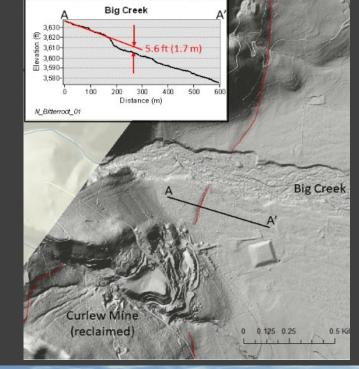
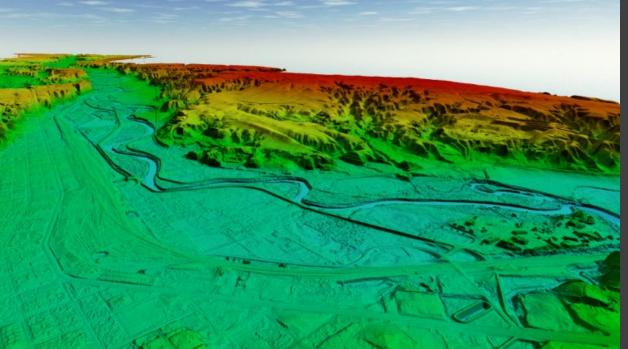
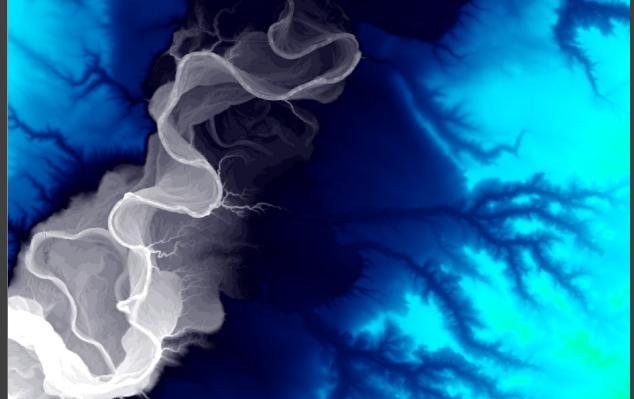



Image from ESRI ArcGIS Desktop Help













PURPOSE

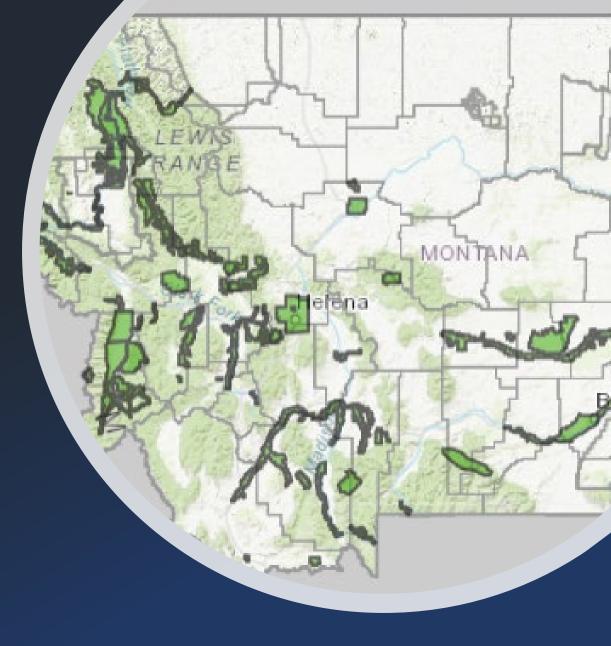
Provide recommendations for the collection, maintenance, and dissemination of lidar data in Montana. The goal of the plan is statewide lidar coverage by the end of 2023.

States with a plan are in the best position to leverage funding opportunities and achieve statewide lidar coverage.



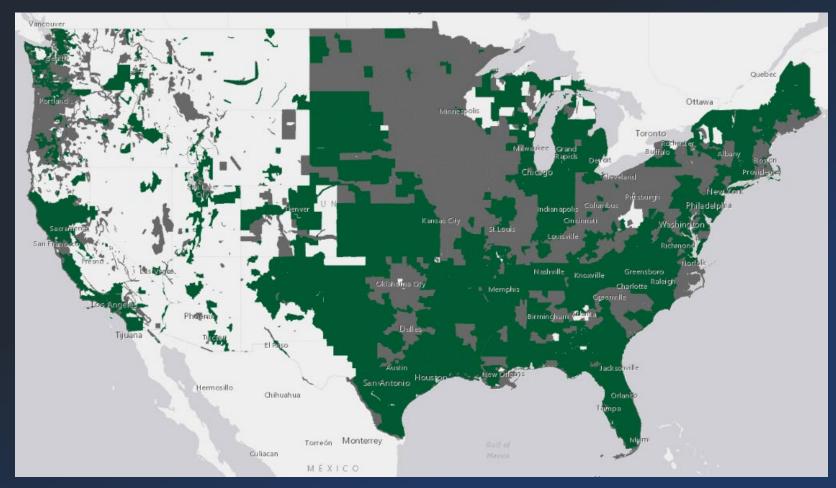
PROBLEM STATEMENT

Most lidar acquisitions in Montana have been a piecemeal approach. This is not cost-effective, is hard to manage, is expensive to fly, does not realize the full potential of lidar uses, and can lead to overlapping acquisitions.



PROBLEM STATEMENT

Lidar coverage is woefully incomplete in the West.



Gray = lidar of any quality Green = lidar meeting USGS Specs.

Description	Square Miles	Percent of MT Total Area
Existing lidar coverage, any quality and any collection date	47,000	32%
Existing lidar coverage meeting USGS baseline specifications (QL2 or better)	42,000	28%
Existing lidar coverage that has become dated (more than 10 years old, 2008)	500	< 1%
Overlapping acquisitions	2,000	< 1%
Lidar needed to reach the goal of the Montana Lidar Plan (complete coverage)	100,000	68%



BENEFITS

Though expensive, the collection of elevation data in the form of lidar has a good benefit/cost ratio and ROI

Expected annual	\$13.08 million
benefits	
Payback	3.8 years
ROI	2.1 to 1

Carswell, 2014 and Maune, 2017



terrain modeling, ski slopes, new ski areas 1. 33. mapping of riverine areas snow avalanche hazard mapping (potential use) 2. 34. dam and levee safety flood risk mapping 3. 35. state forest health better contour maps needed 4. 36. fire risk/fuels 5. transportation and sidewalk design (*potential use*) 37.natural resources damage recovery and planning building footprints 6. 38 geophysical properties to support river restoration activities locating/preserving cultural resources (potential use) 7. 39 transportation and infrastructure design 8. 9. 10.

Lidar Uses and Opportunities for Montana

- 12. seismic analysis/risk mapping
- 13. modeling for groundwater development
- 14. water resources investigations and modeling
- 15. mapping surface water (hydrography database)
- 16. structures database
- 17. control point database
- 18. education and training
- 19. earth sciences research
- 20. geophysical engineering
- 21. landslides

11

- 22. water quality modeling
- 23. engineering and design
- 24. remediation
- 25. mining and reclamation
- 26. landfill and waste management
- 27. archeology and cultural resources
- 28. superfund sites
- 29. stormwater modeling
- 30. wetland mapping
- 31. disaster response

43 fish and wildlife habitat mapping

- 44 land cover mapping
- 45 Tribal resiliency planning
- 46 storm water infrastructure
- 47 tribal transportation planning
- 48 surveying
- 49 energy siting (assumed use)
- 50 tree assessment/removal (assumed use)
- 51 vegetation structure mapping, e.g for sage grouse
- 52 watershed boundary delineation
- 53 conservation planning
- 54 water resources management and planning
- 55 infrastructure design, construction, and maintenance
- 56 survey and ground modeling
- 57 water supply: municipal, rural, industrial and irrigation
- 58 renewable energy wind
- 59 height, shape, and height to crown of trees, forest inventory parameters 60 wildlife movement corridors

Appendix A page 31

Who would use lidar data in Montana?

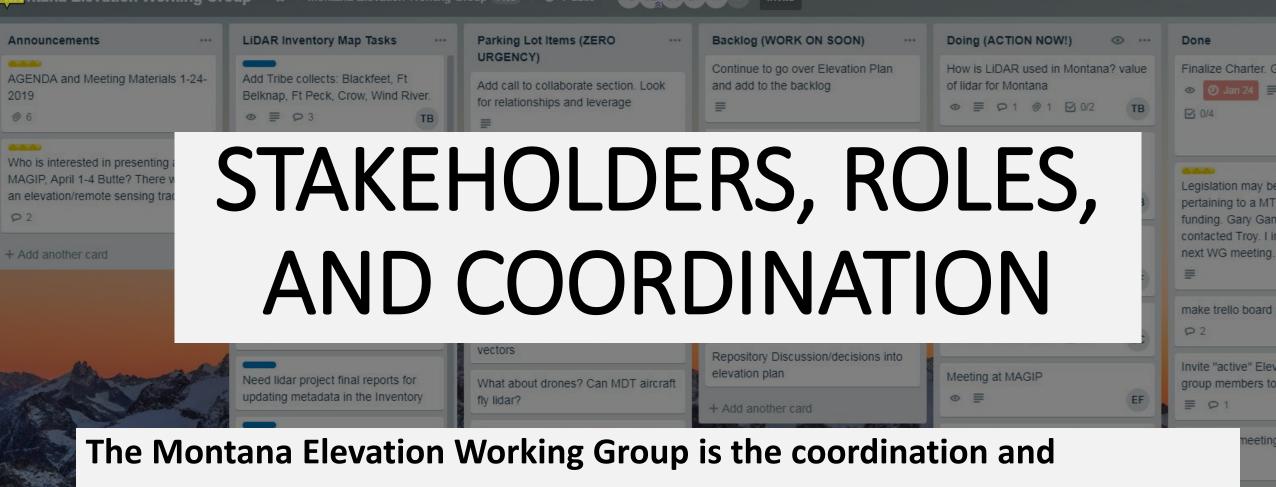
- 1. Bridger Bowl Ski
- 2. City of Great Falls
- 3. MHS SHPO
- 4. Lewis and Clark County
- 5. Missoula County
- 6. Montana Bureau of Mines and Geology
- 7. Montana State Library
- 8. Montana State University
- 9. Montana Tech
- 10. MT DEQ
- 11. MT DNRC
- 12. MT DOJ NRDP
- 13. MT DOT

14 MT FWP 15 MT NHP **16 Northern Engineering and Consulting 17 Northwestern Energy** 18 NRCS **19 The Nature Conservancy** 20 Pioneer Technical Services, Inc. 21 Ravalli County 22 Stahly Engineering & Associates, Inc **23 Tribal Nations** 24 University of Montana 25 Yellowstone Ecological Research Center Appendix A page 31

MONTANA STAKEHOLDER LIDAR USES



mtana Elevation Working Group 🏫 | Montana Elevation Working Group Free | 🤀 Public | TB JE CC EF M 5 Invite



communication foundation necessary to execute the Montana Lidar Plan.




tive up agenda

Montana Elevation Working Group

> Federal, State, County, local, private participants



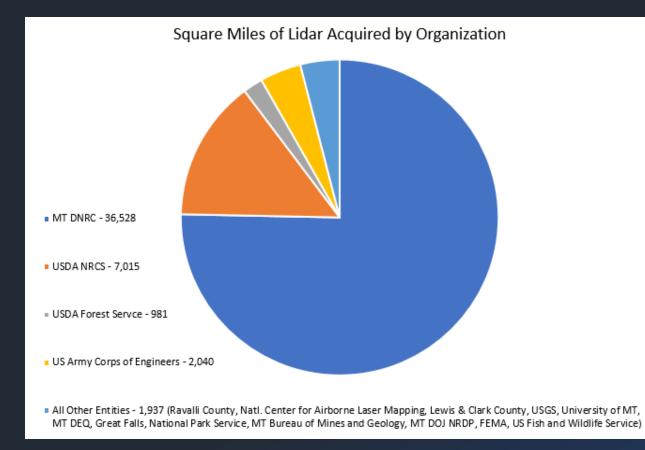


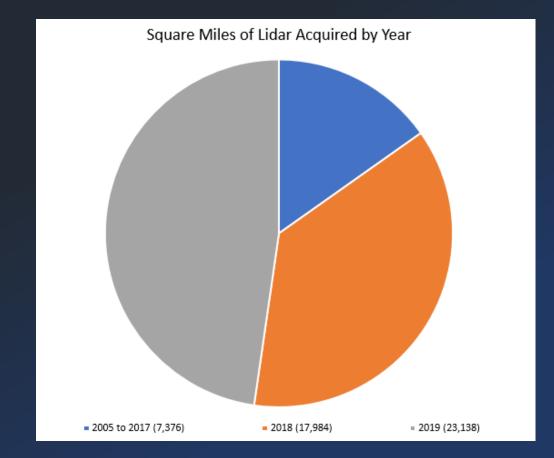
Montana Lidar Plan, Appendix B page 35

PAST ACQUISITIONS AND THE MONTANA LIDAR INVENTORY

Most lidar acquisitions to date in Montana have been single-agency, rather than built on partnerships.

Federal funding has been critical.



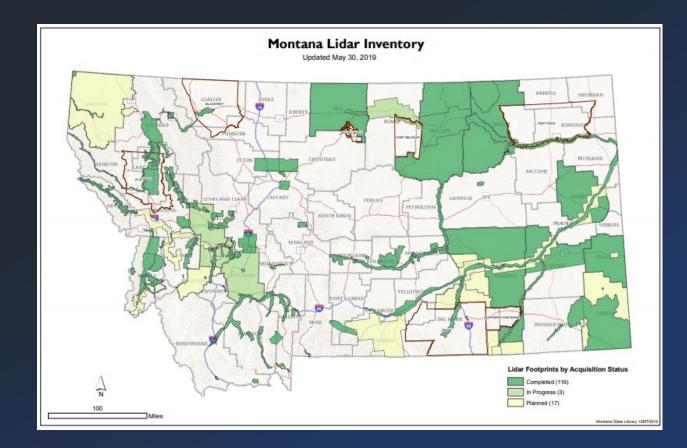


Montana Lidar Inventory

1. Completed/in-progress acquisitions

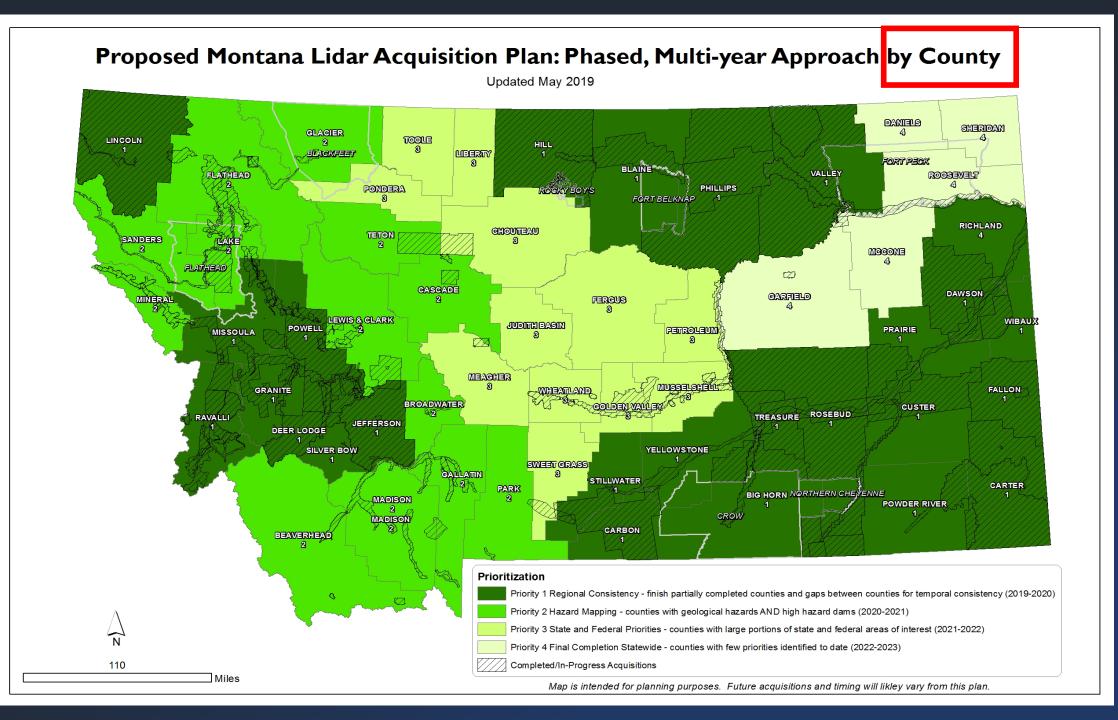
2. Planned lidar acquisitions

3. Priority areas of interest for future acquisitions



http://msl.mt.gov/gis/lidarinventory

page 16-17



page 20

Recommendation

Recommendation 1: Enhance the Montana Lidar Inventory to readily report overlapping areas of interest, with the purpose of prioritizing areas by county based on partnership opportunities. Actively engage additional Montana experts from various professions and sectors to submit their priority areas of interest. Include federal priorities from SeaSketch in the Montana reporting.

PARTNERSHIPS AND COLLABORATION

- Differing fiscal and project timelines have made multi-agency partnerships difficult.
- Ideally, acquisition planning should be in motion approximately 18 months to two years ahead of the planned collection date.

See Acquisition Planning Calendar, page 22

This is why Montana needs a plan!



Recommendations

Recommendation 2: Develop a 3DEP BAA application template that cites the Montana Lidar Plan. This template will expedite application development and demonstrate that Montana is coordinated and has a plan. Similarly, develop a Montana lidar contract template for projects that cannot be conducted through 3DEP (or are not awarded). This contract will ensure consistency across future acquisitions.

Recommendation 3: Task the MEWG with actively pursuing partnership opportunities when new collections are in the early planning phase or where there are overlapping priority areas of interest.

Recommendation 4: Task the MEWG with providing technical assistance and review of 3DEP BAA applications and lidar acquisition agreements in Montana.






Technical Specification

National Geospatial Program

Lidar Base Specification

Chapter 4 of Section B, U.S. Geological Survey Standards Book 11, Collection and Delineation of Spatial Data



Techniques and Methods 11–B4 Version 1.0, August 2012 Version 1.1, October 2014 Version 1.2, November 2014 Version 1.3, February 2018

U.S. Department of the Interior U.S. Geological Survey

Technical Specification

<u>Recommended</u> Quality Level 1

<u>Required</u> Quality Level 2

Recommended:					
Quality	DEM Cell Size	Aggregate	Aggregate	Absolute Vertical	Relative Vertical
Level 1		Nominal	Nominal	Accuracy	Accuracy
		Pulse	Pulse		
		Spacing	Density	RMSE _z (nonvegetated)	(repeatability)
					RMSDz
Topo Lidar	1 m	0.35 m	8 pls/m²	0.1 m	0.06 m
	(3 foot)				
	0.5 m (1.5 foot)				
	DEM possible				
Table C. Manten als assessmented diday suplitudes al					

Table 5. Montana's recommended lidar quality level.

_	-					
	Quality	DEM Cell Size	Aggregate	Aggregate	Absolute Vertical Accuracy	Relative Vertical
	Level 2		Nominal	Nominal		Accuracy
			Pulse	Pulse	RMSE _z (nonvegetated)	
			Spacing	Density		(repeatability)
						RMSD _z
\vdash	_	-				
	Торо	1 m	0.71 m	2 pls/m ²	0.1 m	0.06 m
	Lidar					
		(3 foot)				
		(-))				

Table 6. Montana's required lidar quality level.

Montana Deliverable Standards

- Bare-earth AND Highest-hit (surface) elevation model
- All rasters (bare-earth DEM, highest hit surface elevation model, hillshade, etc.) mosaicked to the entire project extent, or to 1:24,000 USGS quadrangle extents if the project area is large (e.g, countywide acquisitions)
- LAS Dataset for the entire extent
- All spatial data in the Montana State Plane Coordinate System NAD83 (2011), NAVD88, GEOID12B, meters
- Consistent file formats across acquisitions
- File formats that perform well at large size (e.g. *.img)

• Consistent organization, file directory, and naming convention

See Appendix C, page 37



MAINTENANCE AND DISSEMINATION

- MSL is a logical choice for developing and maintaining a repository for lidar data.
- Storage needs are tremendous (~300-500 TB for statewide lidar).
- Significant effort by MSL and NRCS is being applied to organizing and processing past acquisitions and developing a consistent format for public distribution.



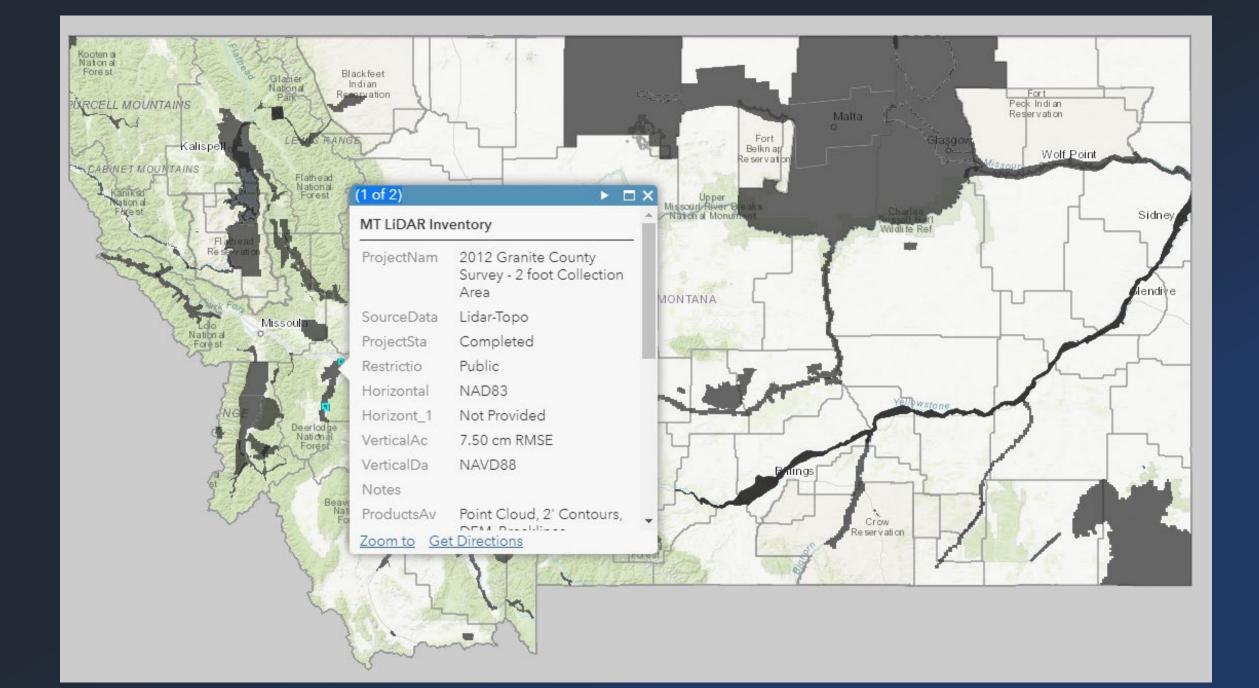
Recommendations

Recommendation 5: The Montana State Library should seek IT budget increases to meet the tremendous data storage needs of a lidar repository. The storage cannot be assumed without additional resources.

page 25

Recommendation 6: Continue to develop a Montana lidar repository at the State Library. Expand the Montana Lidar Inventory to become a lidar viewer and download platform.

page 26



Description	Square Miles	Percent of MT Total Area	Cost based on \$350/mi ²
Lidar needed to reach the goal of the Montana Lidar Plan (complete coverage, with all new lidar acquired at QL1).	100,000	68	\$35 million
Largest sized Montana county (Beaverhead)	5,573	3.8	\$2 million
Median sized Montana county (Dawson)	2,384	1.6	\$835 <i>,</i> 000
Smallest sized Montana county (Silver Bow)	718	0.5	\$250,000

C

0

S

17

Based on \$350 per SM for QL1

Funding Approach

Identify partnership opportunities and leverage the USGS 3D Elevation Program for cost-share.

> Montana Lidar Plan, page 27 and Appendix D page 42

Total Estimated Pr (from previo			
Fundir	% Cost		
Name(s)	Туре	Proposed Contribution for Lidar Data Acquisition, Processing, QA/QC	Share for 3DEP Base Data
Montana DNRC Floodplain Management Program (provided by FEMA)	Nonfederal	\$250000.00	
Montana Bureau of Mines and Geology	Nonfederal	\$1500.00	
NRCS (Montana office)	Federal	\$250000.00	
Montana State Library	Nonfederal	\$1500.00	
USDA Forest Service (Montana office)	Federal	\$50000.00	
Missoula County	Nonfederal	\$10000.00	
Trout Unlimited	Nonfederal	\$1500.00	
Montana Department of Environmental Quality	Nonfederal	\$15000.00	
	Choose One	\$	
	Choose One	\$	
Funding	Partner Totals (from above)	\$579,500.00	62%
Funds Request	ted from 3DEP	\$358,000.00	38%

Hypothetical funding scenario



RECOMMENDATIONS

Recommendation 7: Submit a countywide or larger 3DEP BAA application by October 2019. Continue to submit 3DEP applications in subsequent years. Appendix D provides guidance for 3DEP proposals.

Recommendation 8: Investigate the potential for the Montana State Library to accept funds from other entities and develop cooperative agreements/MOUs for lidar acquisitions. The intent of this recommendation is to function as a consortium, pooling resources to achieve a common goal.

Recommendation 9: Conduct outreach on the Montana Lidar Plan, particularly focused on identifying and forming partnerships.

Recommendation 10: Identify and engage constituents with an interest in championing legislation to make a seed capital investment in lidar.

Known Risks to Plan Execution

- Resources for the MEWG are currently limited to the volunteered time of its membership for meetings, research, documentation, and the execution of project tasks.
- State of Montana funding from the legislature for elevation/lidar data is non-existent, nor requested. State and local dollars are needed to maximize the 3D Elevation Program cost-sharing. (see Oregon example page 27)
- The infrastructure necessary to support storage and data access requirements for statewide lidar is substantial and cannot be assumed without financial support. Initial seed money was provided by the USDA NRCS; however, these funds were intended for a pilot project focused primarily on NRCS lidar holdings. Other states and the USGS have used a data and management cost estimate ranging from 5% (USGS) to 15% (Oregon Lidar Consortium) of the total project cost.
- To date, the largest amount of funding available for lidar acquisition in Montana has come from FEMA through the Montana Department of Natural Resources and Conservation for flood-risk management. DNRC is currently managing their own lidar planning and contracts, and their participation in the 3D Elevation BAA Program for cost sharing is uncertain.

NEXT STEPS

Plan Execution Status Table:

Recommendation	Approximate Schedule	Status (May 2019)
1 – Enhance Lidar Inventory app. Increase expert input of AOIs.	Summer 2019	Early developments
2 - 3DEP BAA application template	October 2019	Completed May 2019
3 – Pursue partnerships	Ongoing cycle	Started (ramp up needed)
4 – Techincal assistance with lidar specifications/deliverables	Ongoing	Ready
5 – Seek IT budget increases		Not started
6 – Lidar repository	Draft release summer 2019	Early developments
7 – Submit countywide 3DEP BAA	October 2019	Completed May 2019
8 – Investigate consortium	October 2019	Not started
9 - Outreach	Ongoing	Started (ramp up needed)
10 – Champion		Not started

page 6

A big win already!



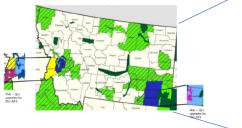
United States Department of the Interior

U.S. GEOLOGICAL SURVEY 12201 Sunrise Valley Drive Reston, Virginia 20192

4 June 2019

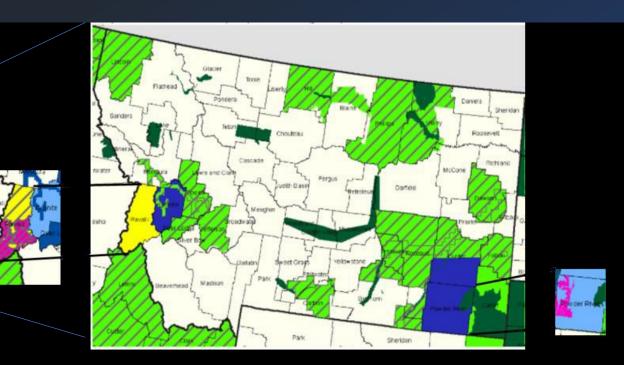
Dear Mr. Blandford,

Congratulations, your proposal for the acquisition and processing of lidar data titled *Montana Statewide Lidar Plan – Phase 1* submitted in response to U.S. Geological Survey Broad Agency Announcement for 3D Elevation Program (3DEP), 140G01 IBR037/6148AS00076 has been recommended for partial funding, not to exceed a 3DEP contribution of \$1,250,000. In addition, the USGS is partnering with the USFS to acquire data for Ravalli County, we hope this data will be of benefit to a number of partners within the state. BAA awards are always based on the availability of funding. The USGS regrets that we have now reached our FY19 data acquisition limits, so were unable to satisfy your entire request, we do encourage your future participation in 3DEP as we collectively work on our mutual goals of state-wide lidar data for Montana. A shapefile of the reduced area is attached.



As your submission proposes to apply all awarded funds against the USGS Geospatial Product and Service Contract (GPSC), no Cooperative Agreement will be issued; rather, the USGS will issue a Task Order against the GPSC, as proposed. In order to proceed with issuance of the Task Order, the following steps will be taken:

 A GPSC representative will begin the Task Order estimation process. During this process, final funding amounts from partner organizations and the USGS will be determined. The USGS recognizes the in-kind contribution of ~18,000 square miles of 3DEP data acquired through the Montana DNRC state contract. The period of performance for the GPSC Task Order will also be finalized. USGS 3DEP contribution of \$1,250,000 to acquire lidar in Montana. (6,300 square miles; 2.5 Counties)





QUESTIONS/COMMENTS PLEASE.