

# Bringing Historical Imagery Datasets to the Digital Age

Tyler Kaebisch, Geospatial Project Manager

Ingenuity, Integrity, and Intelligence.

www.AyresAssociates.com

As early as the mid-1800s, imagery was being collected from kites and air balloons

In the early 1900s and during World War I we saw:

- Reconnaissance
- Start of the military's development of aerial cameras and mounts in aircraft

### Quick History of Aerial Photography





Ingenuity, Integrity, and Intelligence.

## Quick History of Aerial Photography

- First commercial aerial photography firms 1930s
  - Built off the success of WWI aerial photography
  - Photography from this era is the start of the national archive
- World War II 1940s
  - Advances in stereoscopic imagery and photogrammetry
  - Many veterans returned home to work in commercial and academic/research careers
- Start of federal imagery and elevation dataset programs
  - NAIP
  - NDOP
  - National Map
  - Etc.



WE CONDUCT

**Business** 


Integrity

**AYRES** 



### Imagery as We Know it Today

- Film cameras through the 20<sup>th</sup> Century
  - Black and white to color film
  - Infrared and near infrared film
  - More commercial applications
    - Advances in viewing platforms
    - Accuracy and resolution improvements
      - ABGPS/IMU
      - Ground control
    - More affordable





### Imagery as We Know it Today


- Film cameras to digital sensors
  - Film eventually phased out
  - Efficiency and quality improvements
  - RGBI (4-band)
  - Thermal
  - Simultaneous collection with lidar
  - Satellite imagery
  - Oblique collection
  - UAS
  - Mobile mapping
  - Applications are endless!





### What is Historic Aerial Imagery?

- Archived imagery, usually in a rolled film negative format and prints, that may not yet be converted to a digital format.
- Once converted to a standard digital format, this imagery can be run through a series of geo-referencing, rectification, and image mosaic processes.
- The final product can be used in modern GIS viewers and web mapping services.





### **Digital Image Scanner**



are capable of capturing the geometry of the original aerial film and prints to micron levels of accuracy. Using this type of scanner creates digital scans that can be used to create orthoimages, which require high radiometric and geometric accuracy as well as very high optical resolution.

Specialized digital image scanners

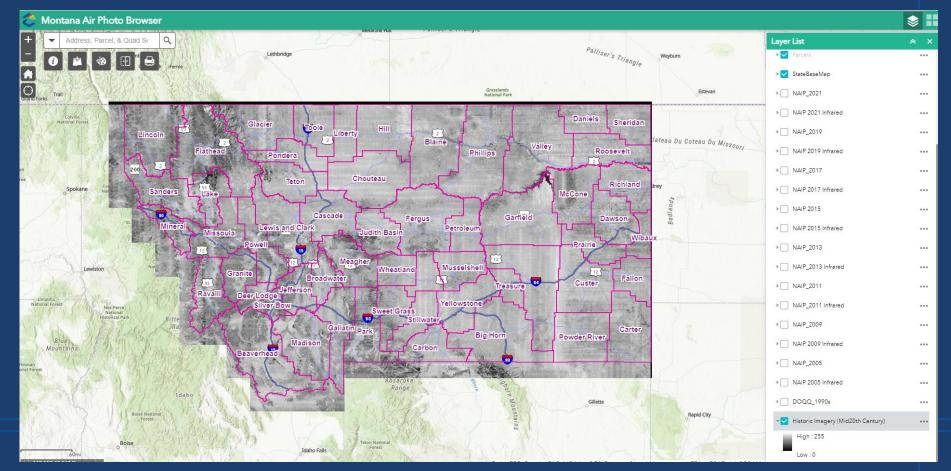
Microns vs. DPI

http://www.wihttps://ncap.org.uk/sites/default/files/NCAP\_Leica\_DSW600.2.jpgld-heerbrugg.com/images/SNAGHTMLdd4df4.PN



#### • Montana Air Photo Browser

• Downloadable NAIP County mosaics (2005-2021) - .sid format - 3 band

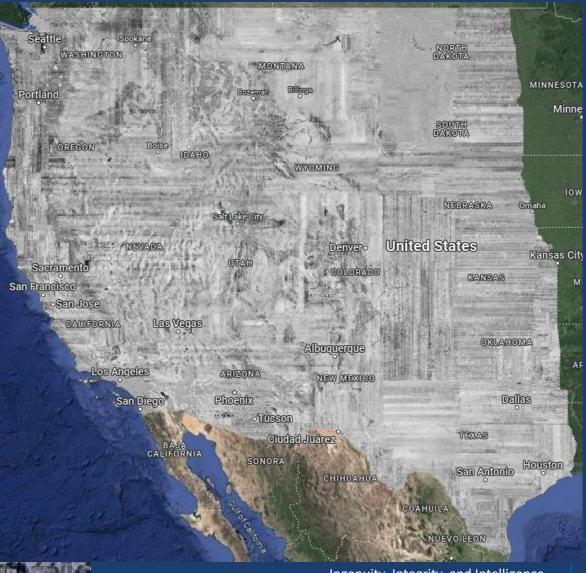




#### • Landscape Explorer

- Historic imagery viewer with slider
- Mid 1950's imagery and current google imagery
- Can download the imagery by tile for free
- Tile index and seamlines are also included in the gis data download option

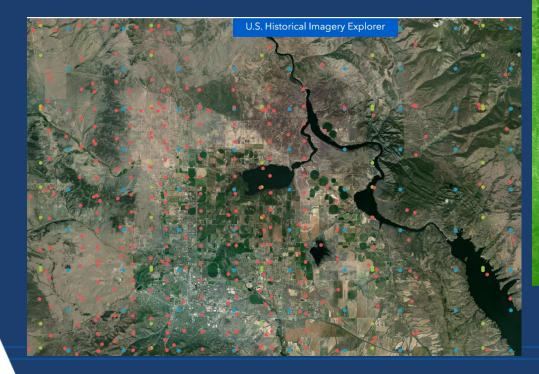


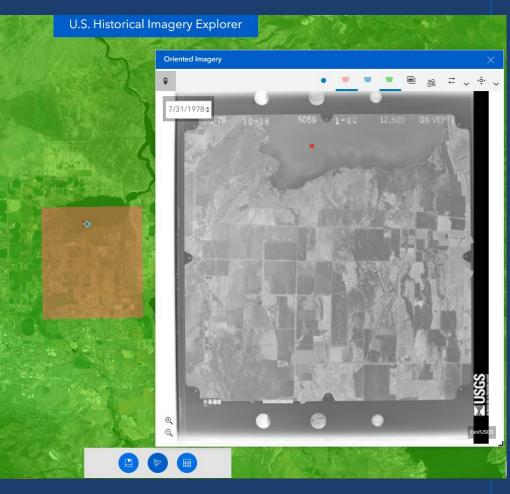


Ingenuity, Integrity, and Intelligence.

### • US Historical Imagery Explorer

- Historic imagery viewer of NAPP and NHAP programs
- Raw film scanned data
- Data from 1950 2000



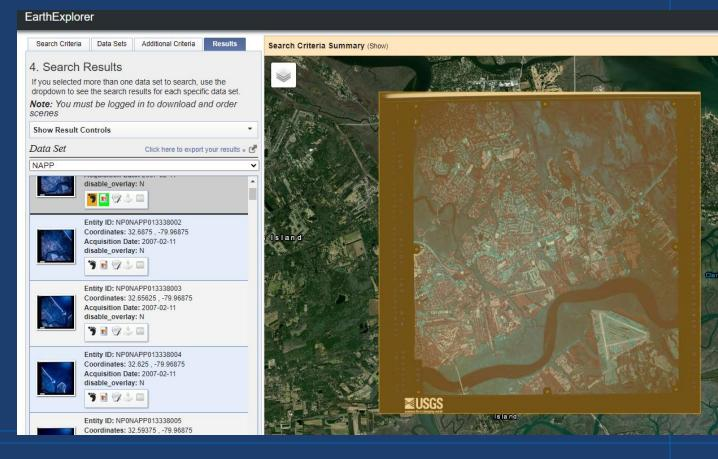




### • Montana State Library

- Current Aerial Imagery 2000's
- Able to order NAIP imagery datasets
- Montana Historical Imagery
  - USGS Single Frame Archives
  - 1940s and 1950s
- Earth Explorer
  - NAIP, NHAP, NAAP, Single Frames







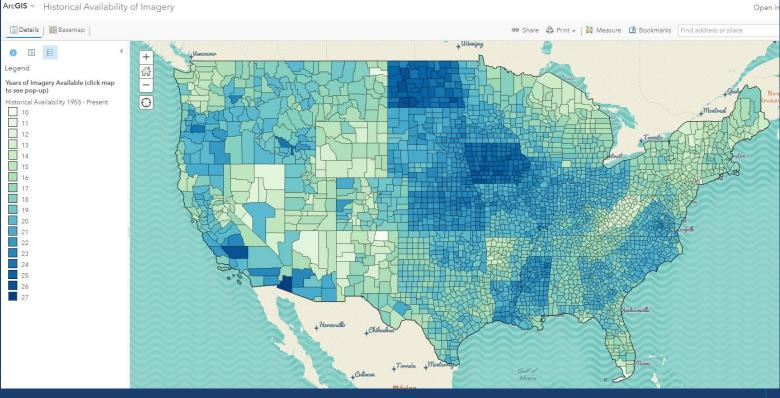


USDA Farm Production and Conservation Business Center U.S. DEPARTMENT OF AGRICULTURE

USDA GEOSPATIAL ENTERPRISE OPERATIONS

125 S State Street Suite 6416 Salt Lake City, UT 84138







#### Montana

State FSA Office: http://fsa.usda.gov/FSA/stateOffices?area= MT

Lewis and Clark - 30049 (AZU)

County FSA Office: http://offices.sc.egov.usda.gov

Square Mile Land Area: 3461

Lewis ai	id Clark - 3	10040 (112)					Square Mile Land Area: 346	
PROG	%cov	YEAR	RES SCL	BAND TYPE	FMT	QTY	REMARKS	
NAIP19	100	2019	0.0040355.047	M4B	MR	1	CCM 6.557GB	
NAIP19	100	2019		NC	MR	1	CCM 6.557GB	
NAIP17	100	2017	0.6	NC	MR	1	CCM 6.670GB	
NAIP17		2017	0.6	M4B	GT	272	QQ 114.712GB	
NAIP15	100	2015	1	NC	MR	1	CCM 4.824GB	
NAIP15		2015	1	M4B	GT	13	QQ 2.176GB	
NAIP13	100	2013	1	NC	MR	1	CCM 4.822GB	
NAIP13	200	2013	1	M4B	GT	329	QQ 55.391GB	
NAIP11		2011	1	M4B	GT	329	QQ 54.907GB	
NAIP11	100	2011	1	NC	MR	2	CCM 4.447GB	
NAIP09	100	2009	1	NC	MR	2	CCM 4.599GB	
NAIP09		2009	1	M4B	GT	329	QQ 55.218GB	
NAIP06		2006	2	NC	GT	234	QQ 7.372GB	
NAIP06	85	2006	2	NC	MR	1	CCM.741GB	
NAIP05	00	2005	1	NC	GT	351	QQ 44.327GB	
NAIP05	100	2005	1	NC	MR	2	CCM 4.694GB	
NAIP04	94	2003	2	NC	MR	2	CCM 192GB	
NAIP04	~~	2004	2	NC	GT	335	QQ 10.477GB	
NAPP3	100	2004	40000	BW	01	555	44 10.47766	
NAPP3	100	2002	40000	BW	TF	70	25.81 GB	
NAPP2	100	1998	48	BW	TF	5	1.94 GB	
NDOP	100	1995	1	BW	MR	2	CCM	
NAPP2	100	1995	48	BW	TF	140	51.62 GB	
NAPP2	100	1995	40000	BW	115	140	51.02.08	
NAPP2 NAPP1	100	1995	40000	BW	TF	18	7.26 GB	
NAPP1	100	1990	40000	BW	L	3	17824-PARTIALLY RECTIFIED	
NHAP1		1988	40000	CIR	TF			
	100		10072			6	6.91 GB	
NHAP1 NHAP1	100	1987	71	CIR	TF	2	2.29 GB	
	100	1987	74	CIR	TF	1	1.15 GB	
NHAP1	100	1987	69	CIR	TF	49	56.33 GB	
NHAP1	100	1984	69	CIR	TF	75	86.49 GB	
NHAP1	100	1984	71	CIR	TF	22	25.36 GB	
NHAP1	100	1984	71	CIR	TF	48	55.2 GB	
NHAP1	100	1984	72	CIR	TF	1	1.15 GB	
NHAP1	100	1984	72	CIR	TF	9	10.33 GB	
NHAP1	100	1984	73	CIR	TF	1	1.15 GB	
NHAP1	100	1984	73	CIR	TF	50	57.43 GB	
NHAP1	100	1984	74	CIR	TF	44	50.53 GB	
FSA	(P)	1978	40000	BW	PI	11	6641 A&B	
FSA	(P)	1966	20000	BW	PI	1	6640	
FSA	(P)	1965	20000	BW	PI	11	6639 A&B	
FSA	(P)	1965	24	BW	TF	291	105.6 GB	
FSA	(P)	1964	24	BW	TF	1486	527.29 GB	
FSA	(P)	1955	24	BW	TF	1322	464.2 GB	

19 Years of Imagery Available For:

#### LEWIS AND CLARK, MT FIPS Code: 30049

Ŧ

--2023-- NAIP23 100% 0.6m M4B --2021-- NAIP21 100% 0.6m M4B --2019-- NAIP19 100% 0.6m M4B --2017-- NAIP17 100% 0.6m M4B --2015-- NAIP15 100% 1m M4B --2013-- NAIP13 100% 1m M4B --2011-- NAIP11 100% 1m M4B --2009-- NAIP09 100% 1m M4B --2006-- NAIP06 85% 2m NC --2005-- NAIP05 100% 1m NC --2004-- NAIP05 100% 1m NC --2002-- NAIP04 94% 2m NC --2002-- NAPP3 100% 40k BW Film --1995-- NAPP2 100% 40k BW Film

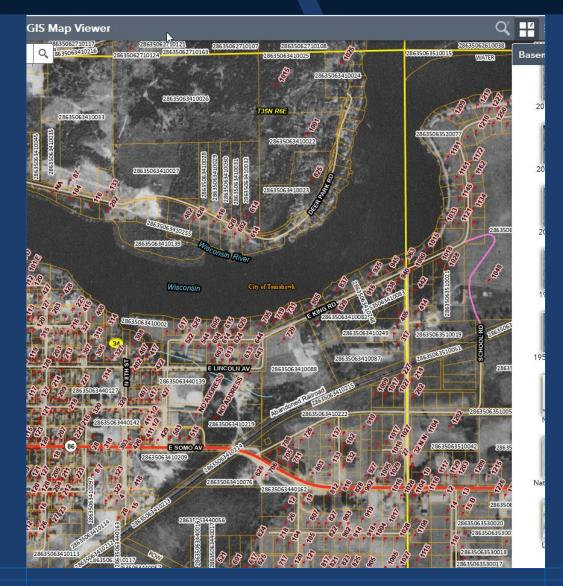
#### • Private collections

- Universities, Map Libraries
- Archived film and prints from 1950s to present
- Digital imagery and elevation data
- Do not throw away your prints!!
- What is hiding in that flat file in your office?





- Historic Occupation Lines
  - Helps with parcel mapping, deed calls, searching locations for old fence lines and survey markers
- Historic Land Use
  - Aiding in parcel mapping, historic survey map layouts and intentions, viewing population growth and changes with the road systems
- Road Layouts
  - Aids with old roadway calls in deeds for parcel mapping, retracing historic survey notes and gives ability to track new and historic road locations and time frames of their construction or abandonments





- Other uses... not limited to:
  - Environmental assessments
  - Change detection
  - Land use analysis and disputes
  - Historical and cultural landmark
     preservation
  - Community engagement





Ingenuity, Integrity, and Intelligence.



GEOSPATIAL



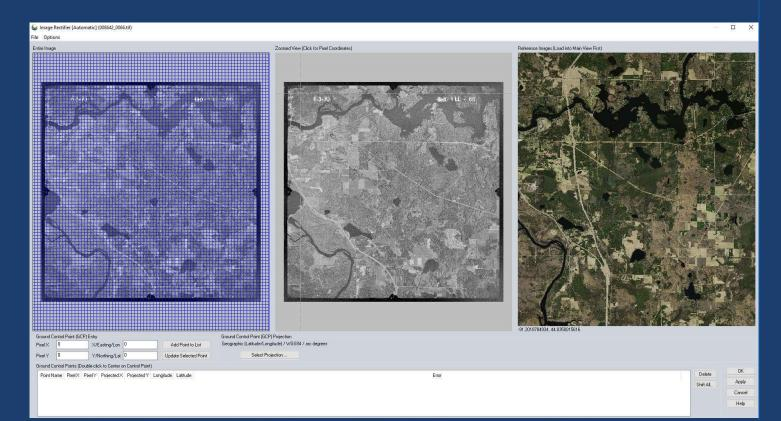


Ingenuity, Integrity, and Intelligence.

### Georeferencing and Rectification Options

#### • Georeferencing:

- Placing the imagery in a geographic correct position using existing basemap data such as digital orthophotos and vector layers (road centerline, PLSS data, lidar intensity images, WMS street maps etc.)
- Generally done with source imagery from contact prints, photo enlargements, or film not scanning with a photogrammetric scanner (calibrated)





### **Georeferencing Option**

#### Rubber sheet method

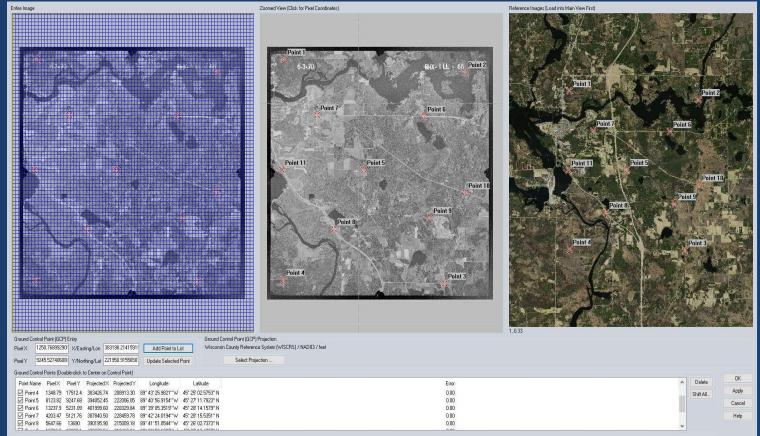
- Minimum 5 points
- Shotgun pattern covering the corners and center
- Coordinate reference
   system of source data

Entire Image	Zoomed View (Click for Pixel Coordinates)	Reference Images (Load into Main View First)
	Point 1 6.3.0 Point 5 Point 5 Point 4 Point 4	Point I       Point Z         Point I       Point Z
	PI Projection nce System (MISCRS) / NAD83 / feet ojection	1,033
Ground Control Points (Double-click to Center on Control Point)		OK
Point Name Pixel X Pixel Y Projected X Projected Y Longitude Latitude	Error	Delete
Point 1 1440.7 919.29 383423.62 235073.78 89*43'25.9827" V 45*29'20.8401" N Point 2 16644.2 1866.04 407278.56 233600.25 89*37'51.1880" V 45*29'06.1290" N	0.00	ShirAL
Point 3 14950.4 17788.2 404781.58 208758.28 89"38'26.6333" W 45"25'00.9112" N	0.00	Cancel
✓ Point 4 1348.79 17512.4 383426.74 208913.30 89" 43" 25.9821" √ 45" 25" 02.5753" N ✓ Point 5 8123.82 9247.68 394052.45 222006.05 89" 40" 56.9154" √ 45" 27" 11.7923" N	0.00	Halp



### Georeferencing Option

- Rubber sheet method
  - 10+ points preferred
  - Improved accuracy within photo






### **Georeferencing Option**

#### • Pros:

- Flexibility of input data/media
- Quick solution for smaller areas

#### • Cons:


- General location accuracy
- Time intensive for large areas
- Limited to source data available





### Georeferencing and Rectification Options

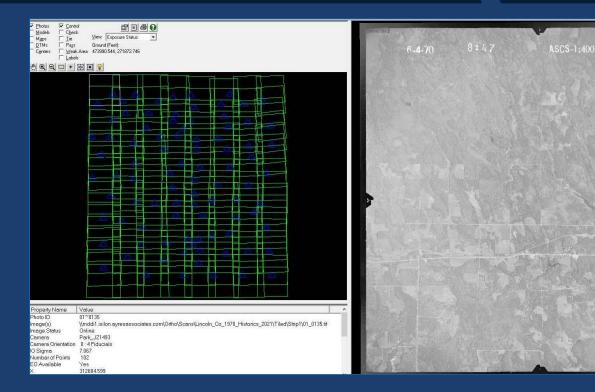
- Rectification:
  - Using aerial triangulation (AT) and underlying surface model to remove geometric distortions in the photo.
  - Requires negative or positive film scanned with a photogrammetric scanner.





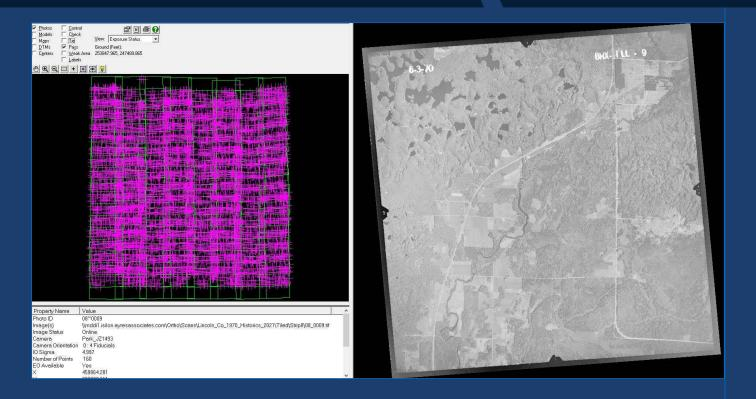
#### Rectification

- AT setup as block using photocenters XY
- Ground control from existing sources including Z
- Given coordinate reference system





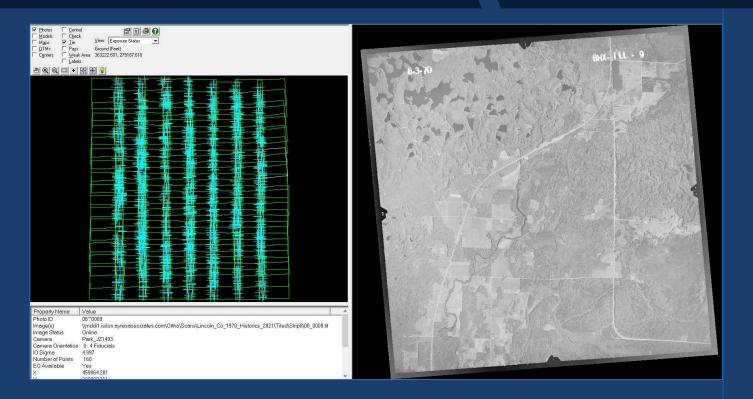
- Rectification
  - Pass point generation XYZ
  - Automated with technician validation
  - Within the photo strip





#### Rectification

- Tie point generation XYZ
- Automated with technician validation
- Ties the photos strip together

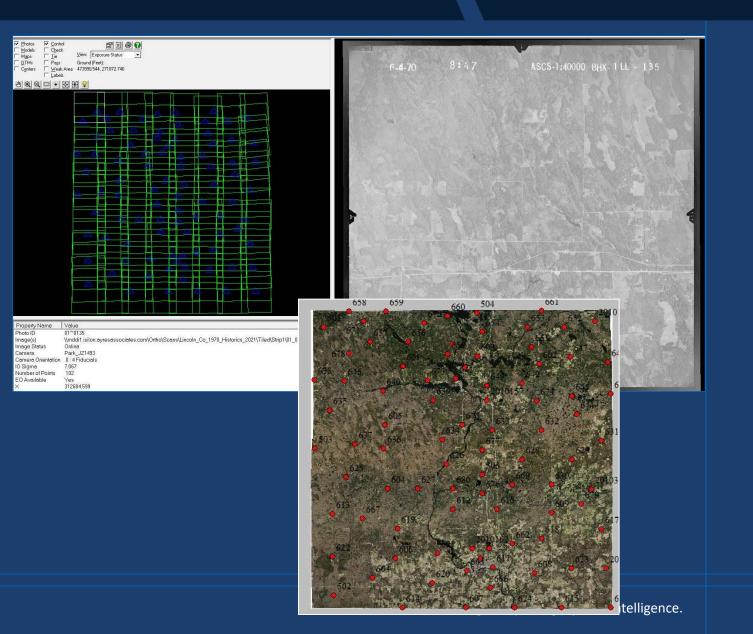




Ingenuity, Integrity, and Intelligence.


#### Rectification

- Read in "ground control"
- Manual by technician in 3D
- Block adjustment
- Different levels of control
  - Existing surveyed
  - Picked off existing data
  - XYZ or XY





- Rectification
  - Rectify using existing or autocorrelated surface
  - Beware of changes to terrain over time: major waterways, highway corridors, developments etc.






#### • Pros:

- Increased accuracy
- Process large areas efficiently
- Block is processed as a whole

#### • Cons:


- Requires AT photogrammetric software suite
- Requires original film scanned with photogrammetric scanner (calibrated)





#### Mosaicing


- Done regardless of image registration option
- Processed as a block





#### Mosaicing

- Manual seamline generation
- Looking for natural features to seam photos together
- Try avoid water feature glare
- Tone balance in-strip or between strips if needed





#### Mosaicing

- Tile generation
- Follow PLSS sections: 9 section, 4 section, 1 section
- Custom client scheme


		VIS.	· · ·	<u> 19</u>
3504_NE_tif	3505_NE.úf	3506_NE.tif	3507_NE.tif	3508_NE tif
3504_SE.tif	3505_SE.tdf	3506_SE of	3507_SE.tif	3508_SE.tif
3404_NE.tif	3405 NE.ur	3406 NE.tif	3407_NE.tr	
3404_SE.tif	3405_SE/tif	3406_SE.tif	3407_SL.tif	3408_SE.tif
3304_NE.tif	3305_NE.tif	3 <u>306 NE.tiř</u>	3307_NE.tif	
3804_SE.tif	3305_SE.td	3306_SE.tif	3307_S5.tif	3308_SE.th
3204_NE tif	3205 N uf	3206 NE.tif	3207_NE tif	
3204_SE.tif	3205_SE.EF	3206_SE.tif	3207_SE.tif	3208_SE.6f
3.04_NE.tif	3105 NF. tif	3106 NE DE	3107_NE.tif	
3_04_SE.tif	3105_SE.tif	3106_SE.tif	3107_SE.tf	3108_SE.tif
			) - Alter	




Ingenuity, Integrity, and Intelligence.

#### Mosaicing

- Final QC by Technician
  - Image artifacts
  - Seamline issues
  - Localized tone and contrast issues
  - Expected accuracy based on registration method
- Final Products
  - GeoTiff Tiles
  - Compressed Tiles
    - Mrsid
    - ECW
    - JPG2








### Project Summary and Results

- Lincoln County, WI 1970 Summary
  - Negative film scanned by USDA in Salt Lake City, UT
  - Flown at 1:40,000 (1"=3,333' Negative Scale)
  - AT and rectification method
  - 2015 PID ortho control (2.4' horizontal)
    - XY picked off imagery
    - Z applied with lidar DEM 2015
  - Rectified to generalized lidar DEM to 2' pixel resolution
  - Manual seamlines and tone balanced
  - Tiled to 9 PLSS section tiles

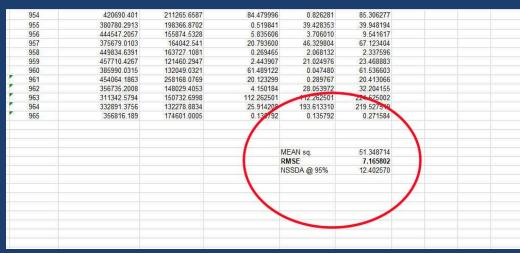





### **Project Summary and Results**

#### Lincoln County, WI 1970 Summary

- 65 points used to verify relative accuracy
- Relative horizontal accuracy compared to 2015 ortho = 12.4' at 95% confidence
- In between ASPRS Class II and Class III 60cm horizontal accuracy standard (9.6' to 14.4')








### **Project Summary and Results**

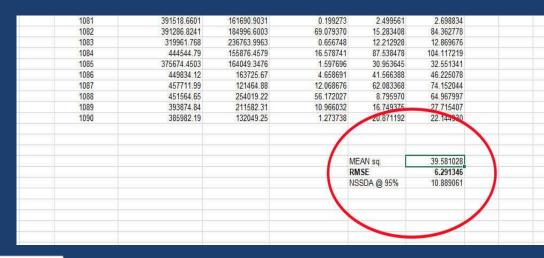
- Lincoln County, WI 1980 Summary
  - Negative film scanned by USDA in Salt Lake City, UT
  - Flown at 1:40,000 (1"=3,333' negative scale)
  - AT and rectification method
  - 2020 PID ortho control (2.4' horizontal)
    - XY picked off imagery
    - Z applied with lidar DEM 2015
  - Rectified to generalized lidar DEM to 2' pixel resolution
  - Manual seamlines and tone balanced
  - Tiled to 9 PLSS section tiles






#### • Lincoln County, WI 1980 Summary

- 90 points used to verify relative accuracy
- Relative horizontal accuracy compared to 2020 ortho = 10.8' at 95% confidence
- Very close to ASPRS Class II 60cm horizontal accuracy standard (9.6')
  - 2 outlying points from meeting Class II







- Lincoln County, WI 1938
   Summary
  - Contact prints desktop scanned by Arthur H. Robinson Map Library at 600 dpi
  - 1:20,000 (1"=1,666' negative scale)
  - Georeferencing method
  - Minimum 9 points per image used for registration
  - Manual seamlines and tonal balance
  - 1' pixel resolution tiled to 4 PLSS section tiles.

#### Search Q 0 + -О 0 9 Lincoln County Photo Taken: 8/14/1938 0 0 C O 0 O 0 T34N R5E 134 O O 0

0

WISCONSIN HISTORIC AERIAL IMAGERY FINDER



iversity of Wisconsin Syster

О

0

© Board of Regents of the Ur

- Lincoln County, WI 1938 Summary
  - Estimated accuracy of +/- 30' horizontal relative to 2020 ortho
  - Very good in spots close to registration areas
  - Not as tight in areas in between registration areas
  - Limited accuracy based on number of registration points
  - Still a good product for reference given input media and era of flight






- Lincoln County, WI 1938
   Summary
  - Estimated accuracy of +/-30' horizontal relative to 2020 ortho
  - Very good in spots close to registration areas
  - Not as tight in areas in between registration areas
  - Limited accuracy based on number of registration points.
  - Still a good product for reference given input media and era of flight



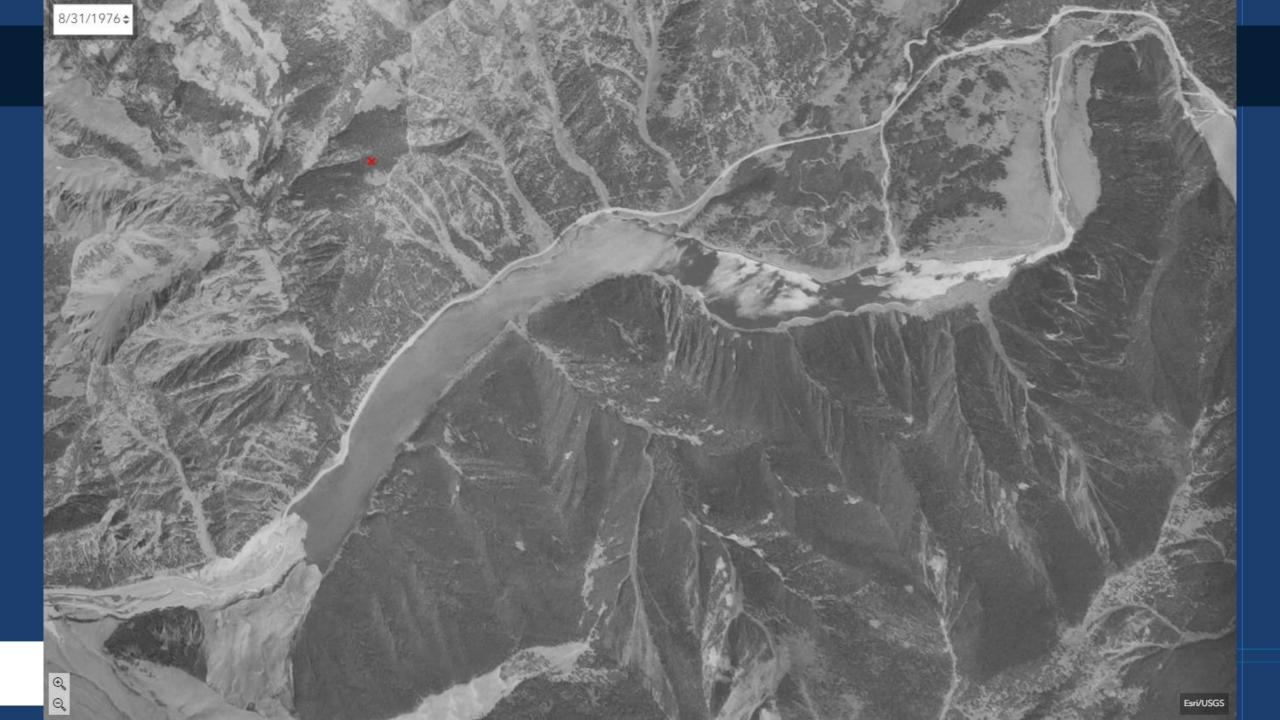


- Lincoln County, WI 1938 Summary
  - Estimated accuracy of +/-30' horizontal relative to 2020 ortho
  - Very good in spots close to registration areas
  - Not as tight in areas in between registration areas
  - Limited accuracy based on number of registration points
  - Still a good product for reference given input media and era of flight
















#### Prairie River Dam Removal







#### Prairie River Dam Removal

#### 1970





#### Prairie River Dam Removal

#### 2020





### Wittman Regional Airport- Winnebago Co., WI 1934-37





https://www.wisconsinhistory.org/Records/Image/IM11373



### Wittman Regional Airport- Winnebago Co., WI





1957

#### Wittman Regional Airport- Winnebago Co., WI



2020





# **Questions?**

#### Ingenuity, Integrity, and Intelligence.

www.AyresAssociates.com